



Bi-annual Environmental Monitoring Report

Project Number: 42399-02 ADB Loan No. 2755-KGZ (SF)

Reporting Period: January to June 2016

Kyrgyz Republic

CAREC Transport Corridor -1

(Bishkek - Torugart road) Project 3

Section Km479 to 539 (Financed by the Asian Development Bank)

Prepared by: Andrew Taylor TERA International Group Inc. VA, USA

For: Ministry of Transport and Communications Investment Projects Implementation Group



Reviewed by: Name	viewed by: Name Designation in IPIG		Signature / Date
Abdygulov Asylbek Environmental Specialist			

Contents

l.	Part I Introduction	4
1	1.1. Construction activities and project progress	during the previous 6 months4
	1.1.1. General information	4
	1.1.2. Construction activities performed during	ng the reporting period6
1	1.2. Project organization and environmental ma	nagement team6
		nent program implementation and their
	responsibilities	6
1	1.3. Relationships with contractor, owner, lende	r8
II.	Part II - Environmental Monitoring	8
	Pollutant Control Monitoring	8
	Receptor Protection	11
III.	. Part III - Environmental Management	13
3	3.1. The environmental management system (EMS)	. site-specific environmental management plan
	(SSEMP), and work plans	
3	3.2. Site inspections and audits	14
3	3.3 Non-compliance notices	
3	3.4. Corrective action plans	16
	3.5. Consultation and complaints	
IV.	·	19
V.		
VI.	-	
VII.		nt For KJSNR and RMU1
VIII	-	I Management (2016 Season)
IX.	Annex 5 - Status of Borrow Pits - June 2016 At	udit 4
Figi	gure 1: Location of the project alignment and key fe	atures 5
_	gure 2: Environmental Agencies in the Project	
_	gure 3: Location of noise, vibration, air and water qu	
_	gure 4: Noise Levels at the Camp and Barracks (May	
	gure 5: The SSEMP and its supporting documents	
	gure 6: Noise Monitoring plots	
Figi	gure 7: Vibration monitoring plots	4

Figure 8: Air Quality Monitoring plots - Sulphur Di-oxide	6
Figure 9: Air Quality Monitoring plots - Carbon Monoxide	8
Figure 10: Water Quality Monitoring plots - Ph	10
Figure 11: Water Quality Monitoring plots - Sulfates	
Figure 12: Air Quality Monitoring plots - Sulfates (Annual variation)	13
Figure 13: Water Quality Monitoring plots - Suspended Substances	15
Figure 14: Water Quality Monitoring plots - Chlorides	
Figure 15: Air Quality Monitoring plots - Chlorides (Annual variation)	. 18
Figure 16: Air Quality Monitoring plots - Dissolved Oxygen	. 20
Figure 17: 21 June 2016 – Morning 8:00am, snow had cleared by the afternoon	1
Figure 18: Morning of 12 May 2016 8:00am – After overnight snow (50mm)	1
Figure 19: Evening of 11 May 2016 – Some snow on the ground	1
Figure 20: View from Camp on 29 Sept 2015 - note asphalt surface	2
Figure 21: View from Camp on 10 June 2015	2
Figure 22 View from Camp on 5 May 2015 – Start of 2015 season – snow thawing out	2
Figure 23: View from Camp on 29 October 2014 – End of 2014 season, winter snowfall	3
Figure 24: View from Camp on 22 October 2014 (am) – after overnight snow	3
Figure 25: View from Camp on 21 October 2014 (pm) – site clear of snow	
Figure 26: View from Camp on 27 May 2014 – Site clear of snow	4
Figure 27: View from Camp on 8 May 2014 – Start of season with snow on ground	4
Figure 28: Lorries queuing at Border Holding Area (12 May 2016)	5
Figure 29: Precast Concrete production, asphalt plant, crushing and grading areas	5
Figure 30: Muz Tor River Borrow Area – Note regrading on far bank, levelling forground	6
Figure 31: Truck refuelling at dedicated camp facility	6
Figure 32: Onsite refueling of plant by dedicated refueling truck	
Figure 33: Dedicated On-site Medical Clinic at the Camp	7
Figure 34: Septic Tank installed behind Camp – Emptied to facility at Naryn	8
Figure 35: Overnight vehicle parking on rolled hardstanding	8
Figure 36: Waste bins in compound– Solid waste collected and disposed to At-Bashy	9
Figure 37: Oxygen equipment available at Camp medical centre	10
Figure 38: Camp accommodation. Note heat pumps and absence of litter	
Figure 39: Location of Borrow Pits	4
Table 1: Status of KJSNR & RMU equipment procurement	12
Table 2: Status of Environmental management plans	
Table 3: Site visits and audits in the reporting period	
Table 4: Status of Actions identified in the EIA	
Table 5: Corrective Action Plan	
Table 6: Action Plan for 2016 Construction season	
Table 7: Noise Monitoring	
Table 8: Vibration Monitoring	

Table 9: Air Quality – Sulphur Dioxide	5
Table 10: Air Quality –Carbon Monoxide	
Table 11: Water Quality - Ph	
Table 12: Water Quality - Sulfates	. 11
Table 13: Water Quality - Suspended Substances	. 14
Table 14: Water Quality - Chlorides	. 16
Table 15: Water Quality –Dissolved Oxygen	. 19

ABPMP	Amended Borrow Pit Management Plan	Appendix 9 of the EIA
/\DI IVII	7 the had believe it wanagement han	Appendix o of the Env
ADB	Asian Development Bank	
AQP	Air Quality Plan	
BPAP	Borrow Pit Action Plan	Prepared by Contractor
BPMP	Borrow Pit Management Plan	Appendix 9 of the EIA
BPMRT	Borrow Pit Monitoring and Response Team	
BNT3	Bishkek-Naryn-Torugart Road – Project 3	The Project
CAREC	Central Asia Regional Economic Cooperation	
ССР	Plan for Construction Camps	
CRBC China Road and Bridge Corporation		The Contractor
EA	Executing Agency	
EIA	Environmental Impact Assessment	
EMP Environmental Management Plan		
ERP	Emergency Response Plan	
EcolRP	Ecological Response Plan	
GRM	Grievance Redress Mechanism	
HDDV	Heavy Duty Diesel Vehicles	
HSP	Health and Safety Plan	
IPIG	Investment Projects Implementation Group	Executing Agency Agent
KJSNR	Karatal-Japaryk State Nature Reserve	

KR	Kyrgyz Republic	
LARP	Land Condemnation and Land Acquisition and Resettlement Plan	
MOTC	Ministry of Transport and Communication	The Executing Agency
MPC	Maximum Permitted Concentration	
OVOS	Assessment of Environmental Impacts	Russian Acronym
PM	Project Manager	
PRC	People's Republic of China	
SAEPF State Agency for Environmental Protection and Forestry		
SSEMP	Site Specific Environmental Management Plan	Prepared by CRBC
TAEPF Territorial Agency for Environmental Protection and Forestry		
TERA	TERA International Inc.	The Engineer
WMP	Waste Management Plan	

I. PART I INTRODUCTION

1.1. Construction activities and project progress during the previous 6 months

1.1.1. General information

1. The Bishkek – Naryn – Torugart Road - Project 3 (BNT3) is an Asian Development Bank financed Project to upgrade the road from Km479 up to the People's Republic of China (PRC) border at Km539. The alignment passes through the Karatal-Japaryk State Nature Reserve (KJSNR)¹ from Km501 to the border control holding area at Km531. The KJSNR contains Lake Chater Kul; a recognized RAMSAR site. The special importance of Lake Chatyr Kul designates the project as Category A – Environmental, in the ADB project ranking system².

¹ The name of the State Reserve was adjusted in April 2014 to Karatal-Japaryk State <u>Nature</u> Reserve (KJSNR)

² A Category A project is expected to have significant adverse environmental impacts that are irreversible diverse, or unprecedented. A full - scale EIA and report is required including an Environmental Management Plan (EMP).

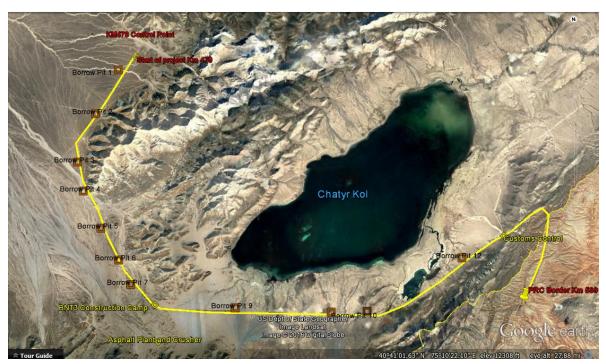


Figure 1: Location of the project alignment and key features

- 2. The starting point of the road is located beyond the Ak Beit Pass in the Arpa Valley at Km479, (elevation 3,150m) just past an official control point at Km478. From this point the road runs across a plain until Km500, when it rises to the Tuz Bel Pass where the project construction camp is located (Km501). At this point the road enters the KJSNR where the alignment skirts Lake Chatyr Kul on its western and southern sides at a distance of at least 2km. At Km 531 the road enters a border control holding area (elevation 3,500m) where there are vehicle parking areas and trailers that provide rudimentary accommodation and catering facilities. Beyond this holding area and checkpoint there is a further 8km to the official border with the People's Republic of China (PRC) at Km539 (elevation 3,725m), the end of the Project. The elevation of the project site creates a unique working environment with extreme weather conditions. No work is possible between October and May when the site is snowbound with temperatures falling to -50° in winter³ (mean temperature of −22 °C in January, and 7.1 °C in July).
- 3. This six monthly Environmental Monitoring Report is the sixth for the Project, covering the first half of the 2016 construction season⁴. It reports on environmental monitoring and performance of the Project. This will be the final construction year and activities on site are much reduced, confined to minor construction, remedial works, erection of road furniture and demobilisation.

³ https://en.wikipedia.org/wiki/Chatyr-Kul

⁴ This Report is for January to June 2016, there was no construction activity on site from January to April 2016.

1.1.2. Construction activities performed during the reporting period

- 4. The 2016 working season commenced on 9th May 2016. Major construction work was completed in the 2015 construction season with only remedial works, street furniture, spill control structures and camp demobilization outstanding. However, in May and June weather conditions were still extremely cold, with several snow days and progress was slow, limited to camp maintenance, remedial works and digging edge drains. In the reporting period site activities were:
 - Remedial works needed after the severe winter (cutting out & asphalting or concreting);
 - Central road marking;
 - Erecting spill controls (precast channels and concrete sumps)
 - Erecting signage indicating road hazards and name boards;
 - Preparing for camp and manufacturing areas for demobilization.
- 5. Project progress at the end of the reporting period Jan to June is 95% completion.

1.2. Project organization and environmental management team

1.1.1. Agencies involved in project/or investment program implementation and their responsibilities

6. The following figure sets out the agencies involved in the project

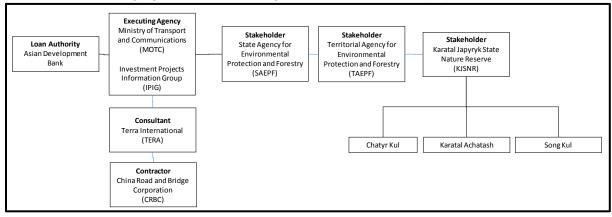


Figure 2: Environmental Agencies in the Project

7. The **Contractor**, CRBC, works under a Design and Build contract to construct the road between Km479 to Km 539, this work includes all development associated with the road. In carrying out the work the Contractor follows the environmental requirements of the Project EIA, with particular emphasis on the requirements of the EMP as updated from time to time. In carrying out the work in line with the EMP the Contractor has prepared a Site Specific Environmental Management Plan (SSEMP) that identifies how environmental controls will be implemented. The contractor is working to the SSEMP.

- 8. The Contractor is responsible for ensuring that all workers engaged on the Project (including Sub-contractors) are suitably trained and perform their duties in an environmentally responsible manner.
- 9. For the Contractor, the Project Manager is responsible for ensuring that the requirements of the EMP have been implemented. Implementation of the EMP and SSEMP on a day to day basis is monitored through an Environmental Officer and a Deputy Environmental Officer. For development of Borrow Pits the Contractor prepared a Borrow Pit Action Plan (supplementing the EIA Appendix 9 Borrow Pit Management Plan and Amended Borrow Pit Management Plan) For borrow areas within KJSNR a dedicated Borrow Pit Monitoring and Response Team (BPMRT) was formed in 2014 and re-trained for the 2015 construction season. As all borrow pit operation is complete the BPMRT was disbanded at the end of the 2015 construction season.
- 10. The **Consultant** (TERA) is responsible for monitoring the performance of the Contractor on site, reviewing and approving environmental reports generated by the Contractor and submitting environmental material to the Executing Agency (MOTC). The Consultants working team is under the direction of the Team Leader and comprises an International Environmental Consultant and a National Environmental Consultant. They are supported on site by the Consultants engineering supervision team.
- 11. The Executing Agency (MOTC) is responsible ensuring for the delivery of the project in line Kyrgyz Republic and ADB environmental requirements. The MOTC report directly to ADB. The Investment Projects Implementation Group (IPIG) of MoTC includes a team of Environmental and Social Safeguard Specialists responsible for the delivery of safeguard activities on a day to day basis.
- 12. Management of the Reserve, that includes Chatyr Kul, is the responsibility of the **KJSNR**, who are based in Naryn, with rangers resident at site. Any entrance to the reserve must be accompanied by KJSNR rangers based at the site. Operation of borrow pits within the reserve required site specific environmental assessments and operational requirements enshrined in a Borrow Pit Management Plan (EIA 2013) and amended Borrow Pit Management Plan (EIA 2015) supplemented with the Contractor's own Borrow Pit Action Plan (Annex 1 in the BPMP of the EIA (2015)).
- 13. The State Agency for Environment and Forestry and the Territorial Agency for Environment and Forestry are responsible for the protection of the environment in the Kyrgyz Republic. The SAEPF approve borrow pits for projects and restoration plans. The SAEPF is the parent organization of the KJSNR.
- 14. An organization chart is presented in Annex 4 organization chart for Environmental Management (2016 Season)

- 15. There have been no changes in Project organization but there have been changes in the Consultants environmental management team. Mr Uvasip Omurbek, the original TERA National Environmental Specialist, resigned his post due to health issues in 2014 (working at altitude). With the assistance of IPIG, TERA identified Mr. Eric Shukurov as a replacement and following the approval process he commenced work at site on 18 August 2014. He was based at site for the 2014, 2015 and 2016 construction season.
- 16. Dr David Green the International Environmental Specialist of MOTC-IPIG was based on the project in KGZ from 19th to 28th May 2016.
- 17. Mr Andrew Taylor the TERA International Environmental Consultant was based on project in KGZ from 6th May to 30th June 2016.

1.3. Relationships with contractor, owner, lender

18. Relations between the Executing Agency (EA), the Consultant (TERA) and the Contractor (CRBC) have been satisfactory, and a good working relationship has developed. Representatives of the KJSNR have become engaged with the Project after strong effort on the part of TERA and IPIG; through workshops and participation in environmental and ecological monitoring including classroom and site ornithological monitoring exercises. This is being strengthened in the 2016 construction season with KJSNR attending training exercises with TERA and IPIG. Attendance is adding data collection and management skills to the KJSNR.

II. PART II - ENVIRONMENTAL MONITORING

- 19. The main concern of ADB in relation to the project is that it should not "result in any net loss of ecological function or degradation of the Chatyr Kul protected area, which is considered to be a critical habitat due to its designation under the Convention on Wetlands of International Importance, also known as the RAMSAR Convention. The Environmental Management Plan (EMP) contained in the Project EIA (Chapter 8) comprises a: two track strategy of:
 - Pollutant source control and monitoring (including proactive mitigation of potential impacts from road construction and operations); and
 - Receptor Protection (including upgrading the protected area facilities and management capacity, and restoration of sensitive habitats in the Chatyr Kul ecosystem (in effect, this is an in situ biodiversity offset).

Pollutant Control Monitoring

20. Monitoring of the environmental indictors of noise, vibration, air quality and water quality has been carried out on a monthly basis since June 2013, monitoring is suspended outside the

construction season (October to May). The following figure indicates monitoring points used during the project. A full set of monitoring data and graphical representations is included in Annex 1: Monitoring data.



Figure 3: Location of noise, vibration, air and water quality monitoring sites

21. Monthly monitoring of **noise** has been carried out in the 2013, 2014, 2015 and 2016 construction seasons. Since the laying of base course in the latter part of the 2014 construction season there has been a marked reduction in noise generated by road traffic (65dB to 45dB) at the camp monitoring station (Km501) and the barracks monitoring station (Km520). This is partly attributable to vehicles running on a smoother running surface. It is noted that in July 2015 the noise levels recorded at the barracks were elevated due to increased road construction activity in this area. The August 2015 data shows that pre-construction noise levels have returned and this trend continued until the end of the 2015 construction season and into 2016. The figure below illustrates this improvement. Note that there was no data collected in May and June 2016 due to poor weather conditions (wind and rain) on the sampling days.

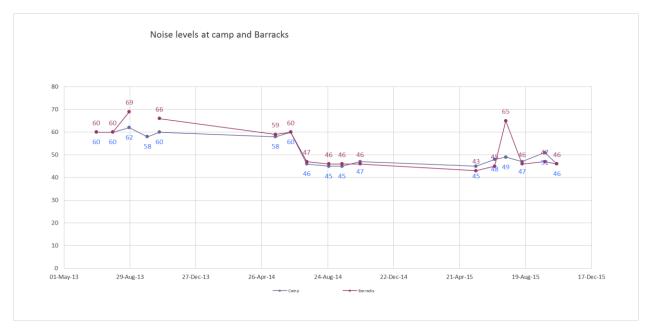


Figure 4: Noise Levels at the Camp and Barracks (May 2013 to June 2016)

- 22. Air quality monitoring has focused on the operation of borrow pits required for construction material and manufacturing areas. Monthly monitoring has been carried out in the 2013, 2014, 2015 and 2016 construction seasons. The open aspect of the site allows airborne pollutants to disperse rapidly and there have been no recorded exceedances of air quality standards. The contractor has been diligent in watering access roads and areas where dust could be generated and has been responsive to requests for additional watering where visual inspection suggests that excessive dust was being generated. In the reporting period no borrow pits are operating but the Contractor continues to water access / haul routes where there is potential for dust generation. There has been no new crushing and screening of material on site in 2016. Similar to noise observations, visual observation suggests that there has been significant reduction in dust generation along the alignment since the laying of base course in the latter part of the 2014.
- 23. **Water quality Monitoring** has focused on the Muz Tor rivere, running immediately west of the Manufacturing area, Kosh Kul (small lake adjacent to the alignment and the Narzan Spring. In terms of construction there has been minimal impact on water quality and in the reporting period, all readings were within allowable parameters.
- 24. Monitoring of ecological indicators (birds, insects, mammals, vegetation and hydro biology) was carried out in June, August and September 2014. In 2015 ecological monitoring focused on training of KJSNR in the collection of ornithological (bird) information, to be used as an indicator of the ecological performance of the KJSNR. In May 2016 two workshops (25th and 26th) were held designed to assist the KJSNR in management of the reserve and it was agreed that monitoring would focus on birds and water quality as indicators.

25. No ornithological monitoring was carried out in May due to the cold temperatures, snow days (with poor visibility) and late arrival of the migratory bird species. A training / monitoring exercise was carried out on the North side of Lake on 7th June 2016, attended by four members of KJSNR. On 8th June TERA and KJSNR confirmed, on site, the locations of transects on the east, south and west sides of the lake. During the reporting period KJSNR has carried ornithological monitoring in June (4 data sets).

Receptor Protection

- 26. This includes upgrading the protected area facilities and management capacity, and restoration of sensitive habitats in the Chatyr Kul ecosystem (in effect, this is an in situ biodiversity offset). This upgrading includes:
 - Procurement of equipment for the KJSNR
 - Training KJSNR in environmental management techniques;
 - Construction of integrated spill controls as part of the road works; and
 - Training Road Management Unit of MoTC in spill control techniques.
- 27. **Equipment procurement**. To facilitate capacity building of the KJSNR, equipment was identified in the EIA and confirmed with KJSNR during a workshop on 4th May 2014 and at subsequent meetings attended by KJSNR, MOTC IPIG, TERA and ADB. The provision of equipment is identified in the contract under provisional sums and is subject to MOTC / ADB approval. Major capital items include (i) provision of a vehicle to allow KJSNR better access to the Reserve; (ii) a boat to allow water quality monitoring and provide a policing role on Lake Chatyr Kul and Song Kul; (iii) mobile accommodation to provide a secure refuge and storage during monitoring exercises; (iv) water quality monitoring equipment. For the RMU spill control equipment and Personal Protection Equipment (PPE) is needed in addition to training.
- 28. TERA has handed over field equipment procured for earlier ecological surveys. Outstanding major capital items are provision of: (i) boat (ii) field accommodation unit; and (iii) water quality monitoring equipment. This equipment will be procured and handed over to KJSNR in 2016, together with the appropriate training.
- 29. **Boat** A Request for Quotation (RFQ) has been prepared by TERA and approved by MoTC and ADB. The RFQ includes provision of a boat with outboard motor, road trailer, basic safety equipment and training in basic boat use and engine maintenance. Quotations have been received and are being processed.
- 30. **Trailer / Field Accommodation Unit** A Request for Quotation (RFQ) has been prepared by TERA and approved by MoTC and ADB. The RFQ includes provision of a mobile accommodation trailer with basic accommodation for two persons including a small kitchen and washing facility. The trailer will provide a secure base on site with the option to

- carry out basic laboratory work and reporting. Quotations have been received and are being processed.
- 31. Lab (Water Quality Monitoring Equipment) A specification for the equipment has been prepared and suppliers contacted to determine willingness to submit proposals. A point of issue is our project requirement for manuals, displays and keypads to be in Russian language and the ability to provide on-site training.
- 32. The following table sets out the progress on procurement.

Table 1: Status of KJSNR & RMU equipment procurement

Element	Agency	Required	Status
		characteristic	
4WD vehicle	KJSNR	Mobility	Procured and handed over
Boat	KJSNR	On water access	
Mobile	KJSNR	Secure and safe	
accommodation		field	
		accommodation	Procurement in progress but
Water quality	KJSNR	Perform on site	running late.
monitoring equipment		monitoring	Turning late.
Spill control	RMU	Clean up spills in	
equipment and PPE		safe	
		environment	

- 33. **KJSNR training**. In May 2016 two workshops (25th and 26th) were held designed to assist the KJSNR in management of the reserve and it was agreed that monitoring would focus on birds and water quality as indicators. During the workshops concern was raised over the operation and maintenance of the water quality equipment. KJSNR have no resident staff with laboratory training and have no access to a laboratory necessary for storage, maintenance and calibration of equipment.
- 34. ADB, IPIG and SAEPF held a meeting on 1st June in Bishkek to discuss the provision of laboratory space in Naryn and a suitably qualified staff member to operate and calibrate water quality monitoring equipment. Major Agreement points of the meeting were:
 - Water quality equipment will be transferred to the Naryn TDEP, where space will be provided and TDEP will conduct water quality monitoring at Chatyr-Kul lake jointly with KJSNR:
 - One Biochemical specialist with relevant education and experience will be hired by Naryn TDEP by the end of July 2016, who will be responsible for water quality monitoring at Chatyr-Kul.
 - Equipment will arrive by the end of August 2016 and the supplier and MoTC International Environmental Consultant will assist in training the recruited specialist on water quality monitoring and data analysis work;

- KJSNR will assign biodiversity and water quality specialists on permanent basis, who
 will be in charge for environmental monitoring and analytical work at Chatyr-Kul: three
 persons have been assigned on permanent basis for environmental monitoring and
 analytical work at Chatyr-Kul Lake, namely Mr. Bolot Zhandraliev Biodiversity, Ms.
 Ainura Asanova water quality and Mr. Talant Omuraliev flora.
- 35. On 22 June 2016 ADB, IPIG and TERA met SAEPF, TDEP and KJSNR in Naryn to view the proposed laboratory space and progress on recruitment. TDEP advised that the laboratory would be equipped and staffed by the end of July. At the same meeting KJSNR requested a new laptop running Microsoft office as the model handed over from the original surveys used discontinued software. SAEPF made a similar request and TERA offered to check the situation when major capital items had been procured. A full list of the meetings and training provided for KJSNR are included in Annex 3 Training and Equipment Procurement For KJSNR and RMU
- 36. **RMU** training. The Road Maintenance Unit (RMU) have responsibility for attending to accidental spills that occur on the alignment. As part of the project, additional interception drains are being constructed within the KJSNR to intercept spills due to incidents on the road. As part of the BNT3 project, provision of equipment and training in its use are identified. The spill response equipment, including Personal Protection Equipment (PPE) and clean up materials have been specified, procured and handed over to RMU. Initial training for RMU957 was carried out at the RMU At Bashy facility on 22nd Sept 2015. On 24th May 2016 a second workshop was held with a focus on practical training on the use of spill equipment procured under the Project. It was decided that an "on-site" training workshop will be held in September 2016 when physical spill controls have been constructed.

III. PART III - ENVIRONMENTAL MANAGEMENT

3.1. The environmental management system (EMS), site-specific environmental management plan (SSEMP), and work plans

37. The following figure identifies the Site Specific documents produced for the project and the relationship with EIA

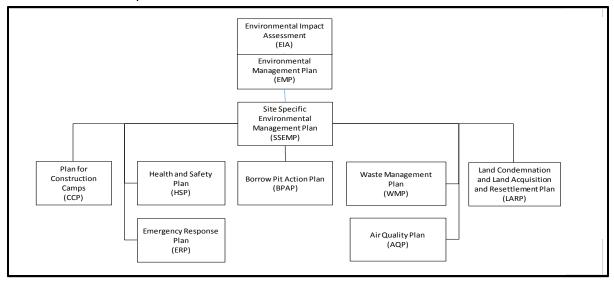


Figure 5: The SSEMP and its supporting documents

38. The following figure identifies the status of environmental documentation on the project.

Table 2: Status of Environmental management plans

Management Plan	Status
EIA with Environmental Management Plan	Latest issue March 2015
Site-Specific EMP (SSEMP)	Submitted, approved
Environmental Monitoring Program	Monitoring commenced 2013. Confirmed in Ecological Response Plan (March 2015).
Borrow Pit Management Plan	Appendix 9 of EIA (July 2013)
Amended Borrow Pit Management Plan	Appendix 9.1 of EIA (March 2015)
Contractor Borrow Pit Action Plan km501-km531	Forms Annex 1 of Appendix 9 (BPMP)of EIA (March 2015)

3.2. Site inspections and audits

- 39. Though construction activity is much reduced, due to poor weather and project wind down, periodic audits of the construction camp, manufacturing area and construction sites have been conducted during the reporting period using checklists that are included in the Site Specific Environmental Management Plan. Audits indicate good environmental performance.
- 40. Formal monthly meetings and reporting between the Contractor's Project Management Staff and the Consultant consolidate weekly Friday progress meetings held to discuss the Project, including road and other safety issues and camp cleanliness. The Contractor team responds positively to the concerns raised at meetings; resulting in improved environmental performance. The Consultant will continue to audit construction sites and camps to ensure that issues are resolved in a timely and appropriate manner.
- 41. The project is checked and audited through a checklist system that clearly identifies the environmental elements "on the ground" that will be targeted as indicators of environmental performance. The checklists are focused on five clearly identifiable site activities of (i) Camp; (ii) camp maintenance area; (iii) camp management and community; (iv) manufacturing area; and (v) working areas (including two additional checklists for borrow pits inside the KJSNR), rather than a single checklist covering all environmental aspects. The checklists also allow three levels of incident reporting, to separate minor incidents from major (non-conformity) issues:
 - Observation: No discernible environmental impact on the site.
 - Opportunity for Improvement: Minor impact that is reversible with minor intervention.
 - Non-conformity: An environmental incident has occurred requiring significant resources to rectify.

42. In addition to the audits performed by the Contractor and Consultant resident site staff other formal inspections, audits and meetings have been carried out by staff of MoTC IPIG, ADB and the ADB resident mission. The following table identifies these site activities.

Table 3: Site visits and audits in the reporting period

Organisation	Purpose	Performed by	Date
	To confirm compliance with project environmental	Deputy Environmental Officer	Daily
CRBC (Contractor)	documentation EIA, SEMP, BPAP.	Environmental Officer	Generally monthly with TERA (11, 13 and 20 May and 11, 17 and 21 June) and 23 May and 2 June BP audit)
TERA	To confirm compliance with project environmental documentation EIA, SEMP, BPAP.	National Environmental Specialist	Generally monthly with CRBC (11, 13 and 20 May and 11, 17 and 21 June) and 23 May and 2 June BP audit)
(Consultant)		International Environmental Specialist	Generally monthly when in field with CRBC (11, 13 and 20 May and 11, 17 and 21 June) and 23 May and 2 June BP audit)
MOTC - IPIG	Safeguards	Env Safeguards	19 May and 23 June 2016
ADB – IED	Safeguards audit	ADB - Sergey Krivoruchko, Colin Rees and Andrew Brubaker	11 May 2016
ADB	Visit to SAEPF provided laboratory in Naryn and site visit	SAEPF-TDEP, ADB, MoTC IPIG, TERA	22 nd June 2016

43. ADB Project Review. Following management workshops for KJSNR on 25th and 26th May presented by IPIG / TERA, a Project Review meeting was held on 27th May attended by Ms Susan Lim, Ms Tran T. Thanh Phuong (ADB - Senior Environment Specialist) Mirdin Eshenaliev (Senior Project Officer - Kyrgyz Republic Resident Mission) Almaz Asipjanov (ADB - Environmental Safeguards Consultant), Dr David Green (IPIG -International Environmental Specialist), and Mr Andrew Taylor (TERA - Consultants Environmental Specialist). On the laboratory additional technical presence is required for the maintenance and operation of water quality monitoring equipment. A further meeting was held on 1st June 2016 between ADB, MoTC, SAEPF and KJSNR to discuss arrangements for administration of post project water quality monitoring, specifically, (i) recruiting a biochemical specialist and (ii) the setting up of a dedicated laboratory in Naryn. KJSNR formally identified three staff members with specific responsibility for monitoring: Mr. Bolot Zhandraliev - Biodiversity, Ms. Ainura Asanova - water quality and Mr. Talant Omuraliev – flora. This meeting was followed by a meeting in Naryn on 22nd June (TDEP, SAEPF, ADB, IPIG and TERA) when the laboratory space proposed was visited and found acceptable and TDEP confirmed that recruitment of a biochemical specialist was proceeding with appointment scheduled for the end of July.

3.3 Non-compliance notices

- 44. Five checklists of (i) Camp; (ii) camp maintenance area; (iii) camp management and community; (iv) manufacturing area; and (v) working areas (including two additional checklists for borrow pits inside the KJSNR) are used by the consultant and Contractor safeguards staff to check environmental performance. The checklists also allow three levels of incident reporting, to separate minor incidents from major (non-conformity) issues:
 - Observation: No discernible environmental impact on the site.
 - Opportunity for Improvement: Minor impact that is reversible with minor intervention.
 - Non-conformity: An environmental incident has occurred requiring significant resources to rectify.
- 45. The site had low activity levels during the reporting period due to poor weather. Site audits found no instances of non-compliance.

3.4. Corrective action plans

46. While the project has been implemented in accordance with the ADB Environmental Safeguards Policy, there has been some delays in project level implementation of specific items identified in Section 8.9 of the EIA – Institutional Responsibilities for EMP implementation. These are (i) installation of spill prevention controls (ii) monitoring equipment procurement and (ii) the ecological monitoring programme. These elements are identified in Table 4 (Status of Actions) and the Corrective Actions in Table 5 (Corrective Action Plan).

Table 4: Status of Actions identified in the EIA

	Environmental Issue Identified	Action taken	Due Date	Status	Responsible Party
1	Implementation of Spill Prevention,	Orientation and training of RMU in spill control		Orientation and safety training of RMU carried out.	IPIG IEC / TERA
	control and countermeasures	techniques and procurement of equipment	Q3 2016	On site training will be conducted in September. Equipment procured and handed over.	TERA
				Practical Training with equipment not completed .	IPIG / TERA
2	Operation phase runoff controls to prevent road	Design and construction of interceptors and	Q3 2016	Contractor design prepared and approved.	TERA /IPIG
	spills entering Chatyr Kul.	retention ponds	Q3 2010	Construction of runoff controls In progress not completed.	CRBC
3	Pollution source environmental	Monthly monitoring by	Q3 2016	Monthly monitoring complied with	CRBC
	monitoring of NVAW	Contractor and Biannual reporting	Q3 2010	Biannual reporting complied with	TERA
4	Post project monitoring of pollution sources	Procurement of monitoring equipment for		Equipment identified and specified	TERA
	poliution sources	KJSNR and training	Q3 2016	Procurement of equipment WQ equipment identified, suppliers identified, procurement in process. Not complied with.	TERA
				Training of KJSNR classroom training (done) WQ training not complied with.	TERA / manufacturers
5	Dissemination of environmental information.	Bi-annual reporting	Q3 2016	Draft bi-annual report for Jan to June 2016 prepared and issued for comment	IPIG
6	Management of the Chatyr Kul	Ongoing ecological surveys		Focus is on ornithological surveys	TERA
	ecosytem	during project and framework for future monitoring	Q3 2016	Engagement of KJSNR – two classroom sessions in June. Twelve fField sessions carried	TERA / IPIG / KJSNR

and analysis for	out in 2016 – partial	
management	compliance, continued KJSNR	
purposes by	site attendance to be	
KJSNR.	confirmed	

47. In order to comply with the EMP the following corrective actions are being implemented.

Table 5: Corrective Action Plan

	Environmental Issue Identified	Corrective action	Due Date	Status	Responsible Party
1	Implementation of Spill Prevention, control and countermeasures	Practical Training with spill control equipment.	Q3 2016	Practical training scheduled Sept 2016	TERA / IPIG
2	Operation phase runoff controls to prevent road spills entering Chatyr Kul	Construction of runoff controls	Q3 2016	Designs completed and approved. Construction in progress	CRBC
3	Post project monitoring of pollution sources	Procurement of equipment and training of KJSNR	Q3 2016	RFQ prepared issued and quotations received. Procurement Scheduled for Q3 2016. Training scheduled for May / June 2016	TERA
4	Management of the Chatyr Kul ecosytem	Engagement of KJSNR – further classroom and field sessions and management plan.	Q3 2016	Ongoing ornithological field work with TERA NES through 2016 construction season. On site session with KJSNR on monitoring and sampling planning Sept 2016	TERA NES

3.5. Consultation and complaints

- 48. A Grievance Redress Mechanism (GRM) has been formally established on site and training and orientation was provided in July 2013. A meeting of the Grievance Redress Group was held in Naryn on 4 July 2013. The TERA Team Leader is the contact person for the GRM. Arrangements for a Grievance Redress Consideration Group are set out in Appendix 10 of the Project EIA.
- 49. In terms of consultations and complaints, there have been no formal complaints received and recorded during the reporting period. The complaints register is kept in the TERA office at the camp (Km 501). A copy of the complaints log is included in the Monthly Progress Report for the project.

IV. PART IV – ACTION PLAN FOR THE NEXT PERIOD

50. In order to comply with EMP, and recommendations of the senior safeguards specialist of Central and West Asia Department, ADB, the following actions should be implemented in close cooperation with IPIG and Contractor.

Table 6: Action Plan for 2016 Construction season

#	Activity	Due Date	Responsible for implementation/ supervision	Review Date
1.	Purchase and handover of environmental monitoring equipment (water quality)	September 2016	DSC/IPIG	
2	Handover of (i) Boat and road trailer; and (ii) accommodation trailer	September 2016	DSC/IPIG	
3	Further Training for KJSNR and RMU	September 2016	DSC/IPIG	1 Oct 2016
4.	Restoration and site cleanup works	Aug / Sept 2016	Contractor/DSC	
5	Construction of spill collection system	Aug / Sept 2016	Contractor/DSC	
6.	Post-construction audit	Spring 2017	DSC/IPIG	

51. **Equipment and Training** - In 2016 the priority is to ensure that the boat, lab (water quality monitoring) equipment and mobile accommodation unit is handed over to KJSNR and associated training programmes delivered to assist in management of the Reserve. Equipment will be sourced in Q2 of 2016 with arrival in Kyrgyzstan scheduled to allow training to be carried out in September 2016. In addition the spill control equipment will be the subject of a practical training session for the RMU. This builds on the classroom training workshops held in September 2015 and June 2016.

- 52. **Ecology** Ecological training (bird surveys) will continue in the 2016 construction season led by the TERA National Environmental Specialist on-site. The first training session on site was conducted on 7th June 2016 and three more were carried out in June. Training on site will continue at a minimum of fortnightly frequency in 2016.
- 53. **Spill Control** The Contractor has prepared construction drawings for the spill control system designed to intercept any major spill on the highway passing through the State Reserve and prevent spilled material entering the Chatyr Kul lake system. Construction commenced at Km529 on 9th June 2016 but was suspended the following week due to heavy rain flooding the excavation. Construction is provisionally scheduled for 6 weeks in July / August 2016. In September 2016 IPIG IES and TERA will lead a practical training session on spill control at the site, the third and final module of RMU spill training.
- 54. **Site Cleanup and Restoration** The Contractor has their restoration plan approved by SAEPF. However, due to the fact that this project is categorized by ADB as "A" in terms of Environment the confirmation of the completion of restoration will be considered after a joint inspection by the environmental specialists of MoTC IPIG (Dr. David Green) and TERA (Mr A Taylor). CRBC has advised that the Asphalt plant will be decommissioned in August, Crushing Plant in September with camp restoration decommissioning and restoration in Spring 2017. Restoration of the borrow pits is well advanced with pits outside KJSNR restored and handed back to government and pits in KJSNR recontoured and topsoil respread ready for seed germination as the weather improves in summer 2016. On 2 June 2016 CRBC and TERA carried out an audit of the restored borrow pits from the starting point of the project upto the camp. The audit report is included in Annex 5 Status of Borrow Pits June 2016 Audit.

V. ANNEX 1: MONITORING DATA

Environmental Monitoring of Noise & Vibration, Air and Water Quality (NVAW) - Upto and including June 2015 monitoring

1) Noise and Vibration

Table 7: Noise Monitoring

	Car	np	Manufacti (crushers, pre-cas	asphalt &	BP9 K	m507	BP10 k	(m514	BP11 I	Km518	Barr	racks	BP12 I	(m528	Border Ho	lding Area	Maximum Permisible Level	Max Recorded	Min Recorded
	Immediate area	Lorries passing	Manufactu ring 200m (S)	Manufactu ring 200m (N)	Immediate area	Lorries passing	Bp10 Km 514 200m (N)	BP10 Km514 200m (S)	BP11 Km518 200m (N)	BP11 Km518 200m (S)	Immediate area	Barracks 50m from Highway	BP12 Km528 50m (W)	BP12 Km528 50m (N)	Immediate area	Lorries passing			
24-Jun-16	No sampling	g due to exc	essive wind																
24-May-16	No sampling	g due to exc	essive wind																
15-Oct-15		46	63	65			59	57	49	47		46	48	47			75	65	46
23-Sep-15		51	69	65			55	52	56	49		47	52	51			75	69	47
13-Aug-15		47	67	63			53	57	46	46		46	46	45			75	67	45
14-Jul-15		49	66	65			59	53	65	49		65	48	49			75	66	48
24-Jun-15		48	65	65			58	53	65	48		45	47	46			75	65	45
21-May-15		45	60	61			55	50	71	45		43	44	43			75	71	43
22-Oct-14		47	67	63			57	53	53	46		46	46	45			75	67	45
19-Sep-14		45	67	63			57	53	74	47		46	48	48			75	74	45
26-Aug-14		45	67	65			57	57	74	47		46	48	48			75	74	45
17-Jul-14		46	68	58			59	57	73	46		47	47	48			75	73	46
18-Jun-14	53	60	45	60			57	68		L	54	60			44	57	75	68	44
21-May-14		58	55	60	57	68		99db Re	sult remove	d 44	44	59	68	57	60	55	75	68	44
22-Oct-13		60									55	66	99db Resu	lt removed			75	66	55
30-Sep-13		58									53	60			67	67	75	67	53
28-Aug-13 29-Jul-13		62 60									57 57	69 60			69 75	68 68	75 75	69 75	57 57
29-Jun-13 29-Jun-13		60									57	60			75	68	75 75	75	57
Max Recorded	66	62	69	65	57	68	59	68	74	49	57	69	68	57	75	68	75	75	49
Min Recorded	53	45	45	58	57	68	53	50	46	44	44	43	44	43	44	55	75	68	43

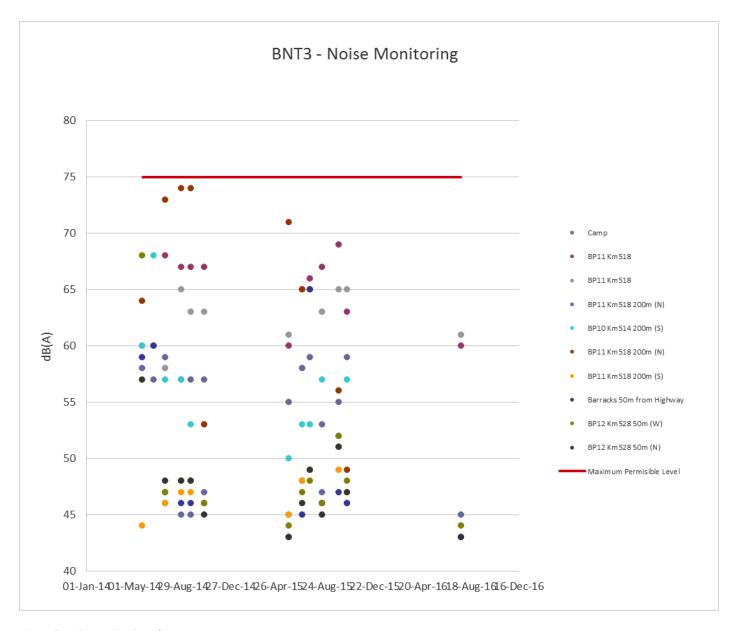


Figure 6: Noise Monitoring plots

Table 8: Vibration Monitoring

	Car	mp	(crushers,	uring Area . asphalt & st yard)	вр9 К	m507	BP10 I	Km514	BP11 I	Km518	Barr	acks	BP12 I	Km528	Border Ho	lding Area	Maximum Permisible Level
	Immediate area	Lorries passing		Manufactu ring 200m (N)	Immediate area	Lorries passing	Bp10 Km 514 200m (N)	BP10 Km514 200m (S)	BP11 Km518 200m (N)	BP11 Km518 200m (S)	Immediate area	Barracks 50m from Highway	BP12 Km528 50m (W)	BP12 Km528 50m (N)	Immediate area	Lorries passing	
24-Jun-16		46	63	65								59	57	49			108
15-Oct-15		75	72	76			75	73	72	75		72	75	73			108
23-Sep-15		77	75	74			77	75	74	76		75	76	75			108
13-Aug-15		76	74	74			76	76	73	77		73	76	74			108
14-Jul-15		75	72	73			74	77	75	75		73	74	75			108
24-Jun-15																	108
21-May-15		71	73	74			75	75	73	77		73	76	74			108
22-Oct-14		74	73	74			75	75	73	77		73	76	74			108
19-Sep-14		76	74	74			76	76	73	77		73	76	71			108
26-Aug-14		78	74	75			57	57	74	47		73	76	76			108
17-Jul-14		46		75			73	57	72	76		74	76	76			108
18-Jun-14		105	97	104			100	107			98	98			97	106	108
21-May-14		107	100	<u>108</u>	104	106	106	98.4	97.8	105	105	107	105	106	<u>110</u>	<u>110</u>	108
22-Oct-13	107	82									106	104			105	107	108
30-Sep-13		82.5									106	104			105	107	108
28-Aug-13	83	105									107	105			103	106	108
29-Jul-13																	108
29-Jun-13																	108

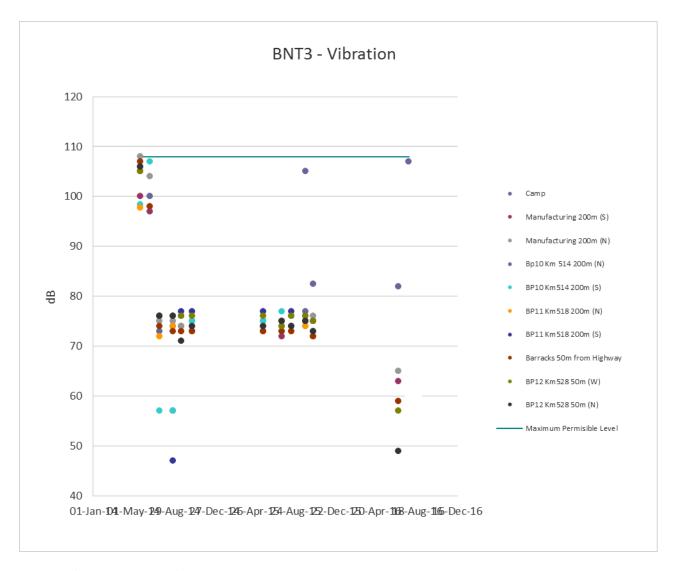


Figure 7: Vibration monitoring plots

2) Air Quality

Table 9: Air Quality – Sulphur Dioxide

Sulphur Dioxide (mg/m3)	Borrow Pit 1	Borrow Pit 2	Borrow Pit 3	Borrow Pit 4	Borrow Pit 5	Borrow Pit 6	Construction Camp	Manufact uring Area	Borrow Pit 9	Borrow	/ Pit 10	Borrov	v Pit 11	Borrow	v Pit 12	Barracks	Border Holding Area	MPL	Range Max	Range Min
										Km	514	Km	518	Km	528					
					Pondi	ng of 1.4				BP10 Km	BP10 Km	BP11 Km	BP11 Km	BP12 Km	BP12 Km	Barracks				
						red (error)				514 u/w	514 d/w	518 u/w	518 d/w	528 u/w	528 d/w	Barracks				į.
18-Jul-13	0.8	<u>1</u>	<u>1.6</u>	1.4	0.8	1.6												0.5	1.6	0.8
14-Aug-13	0.5	0.3	0.3	0.4	0.5	0.5	0.5	0.5										0.5	0.5	0.3
25-Sep-13	0.3	0.4	0.5	0.4	0.5	0.3	0.4	0.4										0.5	0.5	0.3
4-Nov-13	0.5	0.4	0.3	0.5	0.3	0.5	0.4	0.5										0.5	0.5	0.3
21-May-14							0.4	0.4										0.5	0.4	0.4
17-Jun-14							0.5	0.4		0.5						0.4	0.3	0.5	0.5	0.3
17-Jul-14							0.3	0.4		0.4	0.3	0.4	0.3	0.3	0.3	0.4		0.5	0.4	0.3
19-Aug-14							0.4	0.2		0.4	0.3	0.5	0.4	0.3	0.5	0.2		0.5	0.5	0.2
23-Sep-14							0.4	0.2		0.3	0.2	0.4	0.4	0.5	0.4	0.3		0.5	0.5	0.2
25-Oct-14							0.4	0.3		0.5	0.3	0.4	0.5	0.3	0.3	0.5		0.5	0.5	0.3
5-May-15							0.001	0.001			0.001		0.001		0.001	0.001		0.5	0.001	0.001
16-Jun-15							0.001	0.002		0.001	0.002	0.002	0.003	0.002	0.002	0.001		0.5	0.003	0.001
15-Jul-15							0.042	0.036		0.045	0.033	0.039	0.047	0.036	0.036	0.03		0.5	0.047	0.03
13-Aug-15							0.04	0.046		0.037	0.034	0.049	0.046	0.04	0.034	0.031		0.5	0.049	0.031
23-Sep-15							0.04	0.046		0.037	0.034	0.049	0.046	0.04	0.034	0.031		0.5	0.049	0.031
14-Oct-15							0.027	0.038		0.035	0.043	0.04	0.038	0.046	0.035	0.029		0.5	0.046	0.027
19-Jun-16							<0.001	<0.001						<0.001		<0.001		0.5	<0.001	<0.001

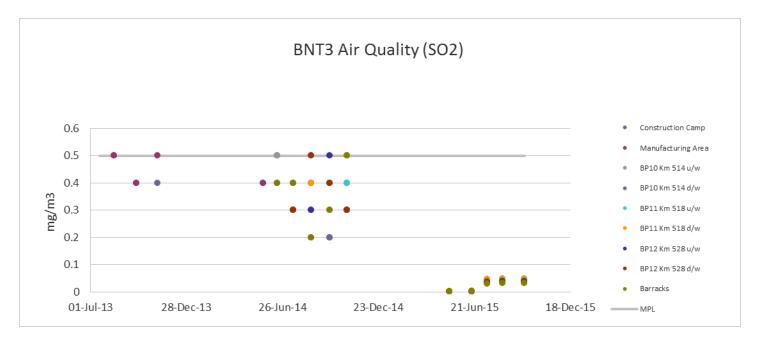


Figure 8: Air Quality Monitoring plots - Sulphur Di-oxide

Table 10: Air Quality –Carbon Monoxide

Carbon Oxide (mg/m3)	Borrow Pit 1	Borrow Pit 2	Borrow Pit 3	Borrow Pit 4	Borrow Pit 5	Borrow Pit 6	Construction Camp	Asphalt Plant & Crusher	Borrow Pit 9	Borrow	Pit 10	Borrow	v Pit 11	Borrow	v Pit 12	Barracks	Border Holding Area	MPL	Range Max	Range Min
										Km.	514	Km	518	Km	528					
										BP10 Km 514 u/w	0	0	0	0	0					
18-Jul-13	2.1	2.7	4.8	<u>8.5</u>	<u>5.3</u>	3.3	2.8											5	8.5	2.1
14-Aug-13	2	4.6	4.5	2.9	4.3	4.9	4.9	5										5	5	2
25-Sep-13	4.9	3.9	4.8	3.3	4.3	3.9	4.1	4.5										5	4.9	3.3
4-Nov-13	3.6	4.8	3.5	3.9	4.1	4.6	4.9	5										5	5	3.5
21-May-14							3.8	4.2										5	4.2	3.8
17-Jun-14							3.6	4.7		4.1						3.9	3.3	5	4.7	3.3
17-Jul-14							3.3	3.7		4.5	4	3.3	3.5	4.5	4.3	4.6		5	4.6	3.3
19-Aug-14							3.6	4.7		3.9	4.2	3.9	3.7	4.8	4.1	4.2		5	4.8	3.6
23-Sep-14							3.9	4.2		4.9	3.2	3.6	3.3	3.7	4.1	4.2		5	4.9	3.2
25-Oct-14							4.6	4.8		4.4	3.8	3.9	4.2	3.4	4.3	5		5	5	3.4
5-May-15							0.7	1.2			2.1		2.6		1.7	1.7		5	2.6	0.7
16-Jun-15							2	1.7		2	2.6	1.9	2.1	1.8	2.3	1.4		5	2.6	1.4
17 Jul 15																				
13 Aug 15																		5	0	0

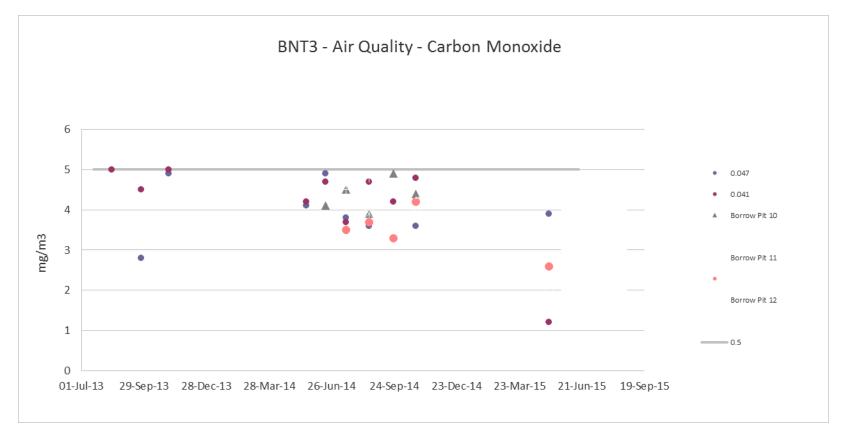


Figure 9: Air Quality Monitoring plots - Carbon Monoxide

Suspended Particulates and Nitrogen Dioxide are both below the MPL and detection limit of the meters.

3) Water Quality

Table 11: Water Quality - Ph

	Muz To	or River	Small	River					
Ph	Muz Tor (u/s)	Muz Tor (d/s)	Km511 (25m u/s)	Km511 (50m d/s)	Chatyr Kul	Kosh Kul	Narzan Spring	Min	Max
						21/ 22 Jun	21/ 22 June 13 - Average o		
18-Jul-13	8.1				9	8.07	6.52	6.5	8.5
14-Aug-13	8.0		7.8			8.6	6.7	6.5	8.5
25-Sep-13	8.0		7.8			8.6	6.8	6.5	8.5
30-Oct-13	8.0		7.5			8.4	7.3	6.5	8.5
21-May-14	8.1				8.1	8.01	6.5	6.5	8.5
17-Jun-14	8.1				8.1	8.04	7.5	6.5	8.5
17-Jul-14								6.5	8.5
19-Aug-14								6.5	8.5
23-Sep-14								6.5	8.5
21-Oct-14	8.1	8.11	8.2	8.3		8.5	7.6	6.5	8.5
5-May-15	7.65	7.39	7.77	6.32			6.3	6.5	8.5
16-Jun-15	7.57	7.71				8.29	6.29	6.5	8.5
14-Jul-15	7.5	7.52				7.6	7.8	6.5	8.5
14-Aug-15	6.13	7.68				7.64	7.45	6.5	8.5
16-Sep-15	7.62	7.65				7.68	8.06	6.5	8.5
13-Oct-15						7.61	7.75	6.5	8.5
21-Jun-16	8.21	8.21				8.63	6.38	6.5	8.5

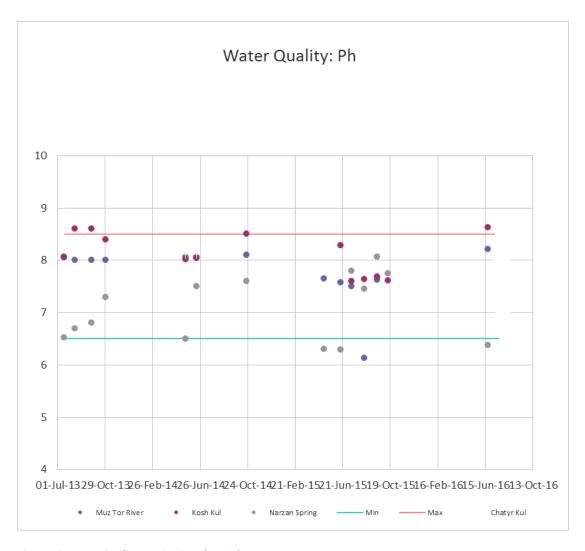


Figure 10: Water Quality Monitoring plots - Ph

Table 12: Water Quality - Sulfates

Sulfates (mg/l)	Muz To	or River	Small	River					
Sunates (mg/i)	Muz Tor (u/s)	Muz Tor (d/s)	Km511 (25m u/s)	Km511 (50m d/s)	Chatyr Kul	Kosh Kul	Narzan Spring	Min	Max
18-Jul-13	20				163	24	65	100	500
14-Aug-13	19		90			23	57	100	500
25-Sep-13	21		83			3 21/2	2 June 13 - Ave	rage	of 4
30-Oct-13	46		51			4	OZ AVE	100	000
21-May-14	20				145	100	65	100	500
17-Jun-14	14				63	52	39	100	500
17-Jul-14	27	28	69	68		50	38	100	500
19-Aug-14	27	26	59	63		46	36	100	500
23-Sep-14	29	27	24	51	33	24	29	100	500
23-Oct-14	28	26	50	55		44	22	100	500
5-May-15	23	33	42	45			18 Average	ge of	3 0
16-Jun-15	9.6	11				34	29	100	500
14-Jul-15	10.7	12				29	31	100	500
14-Aug-15	30	32				45	15	100	500
16-Sep-15	31	33				39	9.9	100	500
13-Oct-15						41	12	100	500
21-Jun-16	12	12				9	8	100	500

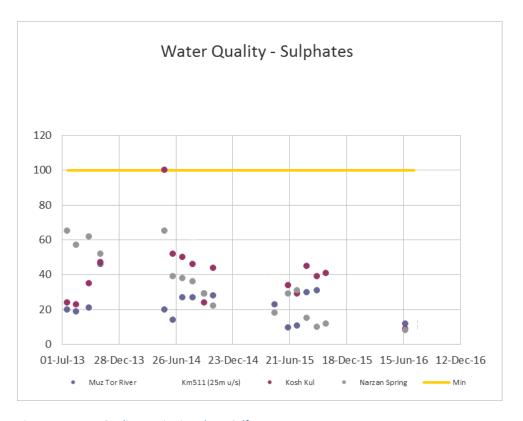


Figure 11: Water Quality Monitoring plots - Sulfates

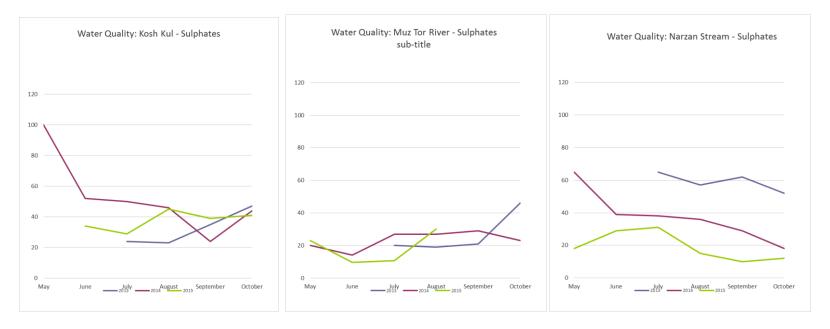


Figure 12: Air Quality Monitoring plots - Sulfates (Annual variation)

Table 13: Water Quality - Suspended Substances

Suspended	Muz To	or River	Small	River					
Substances (mg/l)	Muz Tor (u/s)	Muz Tor (d/s)	Km511 (25m u/s)	Km511 (50m d/s)	Chatyr Kul	Kosh Kul	Narzan Spring	Min	Max
18-Jul-13									
14-Aug-13									
25-Sep-13									
30-Oct-13									
21-May-14	22.8				9.8	61.2	5.2		
17-Jun-14	23.6				12.6	8.4	44		
17-Jul-14	12.4	59.8	2.8	1.8		4	8.6		
19-Aug-14	12.8	60	2.8	1.8		4.3	8.9		
23-Sep-14	12.6	63.4	5.6	2.2	8	4.2	7.8		
23-Oct-14	16.8	24.2	3.6	0.6		2.2	0.4		
5-May-15	20	19.8	13.8	12.2			9		
16-Jun-15	4	5.4				18.4	28		
14-Jul-15	12	2				3	0.8		
14-Aug-15	240.8	299				70.2	2,4		
16-Sep-15	200	291.6				67	3.4		
13-Oct-15						66.2	27		
21-Jun-16	4.4	4.4				11.8	17.6		

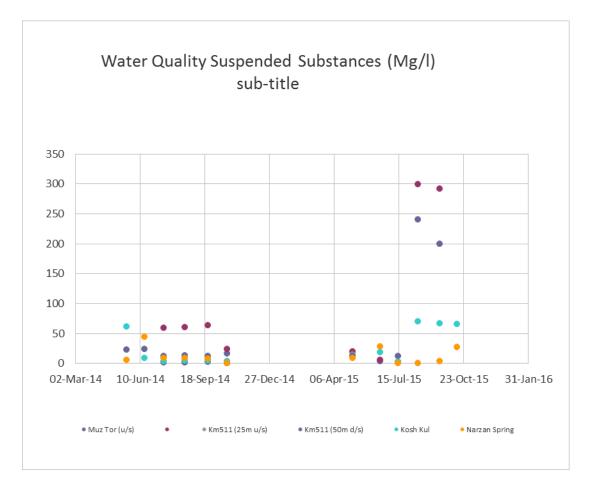


Figure 13: Water Quality Monitoring plots - Suspended Substances

Table 14: Water Quality - Chlorides

Chlorides	Muz To	or River	Small	River					
(mg/l)	Muz Tor (u/s)	Muz Tor (d/s)	Km511 (25m u/s)	Km511 (50m d/s)	Chatyr Kul	Average of	zan Spring	Min	Max
18-Jul-13	6.1				444	32	234	-	300
14-Aug-13	5		16			40	224	-	300
25-Sep-13	6.1		15			9	234	-	300
30-Oct-13	17		16			15	11	-	300
21-May-14	6.1				409	224	234	-	300
17-Jun-14	8.51	21/	22 June 13 - Ave	erage of 4	63.8	95.7	99.26	-	300
17-Jul-14	7.1	7.1	32	30		92	96	-	300
19-Aug-14	9.22	9.93	26	27		77	86	-	300
23-Sep-14	11	9.2	25	26	8	76	82	-	300
23-Oct-14	8.7	9.4	17	16		67	14	-	300
5-May-15	11	11	8.5	8.5			7.8	-	300
16-Jun-15	7.1	6.4				8.5	8.5	-	300
14-Jul-15	8.7	10				20	42	-	300
14-Aug-15	8.1	8.1				7.4	13	-	300
16-Sep-15	29	32		Average	of 3	55	9.2	-	300
13-Oct-15						53	11	-	300
21-Jun-16	4.2	4.2				2.1	1.4	-	300

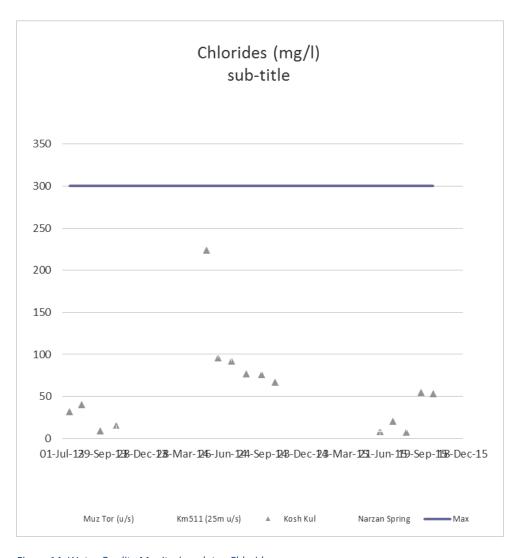


Figure 14: Water Quality Monitoring plots - Chlorides

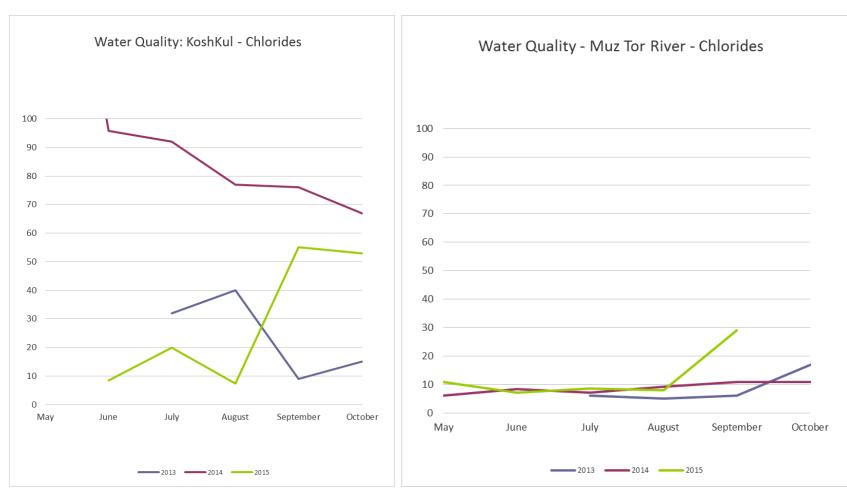


Figure 15: Air Quality Monitoring plots - Chlorides (Annual variation)

Table 15: Water Quality –Dissolved Oxygen

	Muz To	Muz Tor River Small River						
Dissolved Oxygen	Muz Tor (u/s)	Muz Tor (d/s)	Km511 (25m u/s)	Km511 (50m d/s)	Chatyr Kul	Kosh Kul	Narzan Spring	Min
17-Jun-14	9.18				9.83	9.68	10.74	4
17-Jul-14	8.38	8.31	5.51	4.31		9.76	10.01	4
19-Aug-14	8.16	8.2	5.32	4.23		8.67	8.97	4
23-Sep-14	7.53	7.5	6.43	7.03	8	7.33	7.09	4
23-Oct-14	7.33	7.44	5.24	4.81		7.15	6.54	4
5-May-15	7.93	8.3	7.69	8.61			7.1	4
14-Jul-15	7.05	7.01				6.3	5	4
14-Aug-15								4
16-Sep-15	9.9	9.4				10	7.1	4
13-Oct-15						9.2	7.8	4

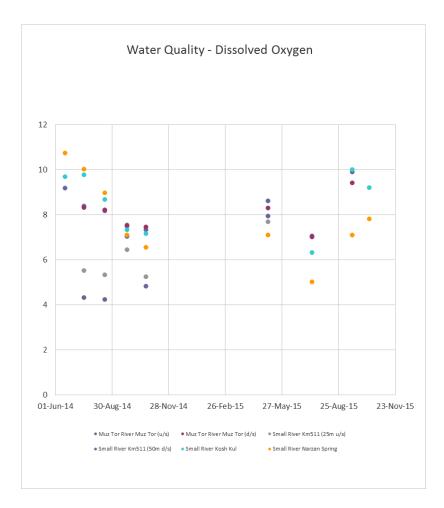


Figure 16: Air Quality Monitoring plots - Dissolved Oxygen

Nitrates, Oil Products Copper, Zinc, Cadmium and Lead are all below the MPL and detection limit of the meters.

VI. ANNEX 2: PHOTOGRAPHS -

Fixed point photography – Camp looking into State reserve



Figure 17: 21 June 2016 – Morning 8:00am, snow had cleared by the afternoon



Figure 18: Morning of 12 May 2016 8:00am – After overnight snow (50mm)



Figure 19: Evening of 11 May 2016 – Some snow on the ground



Figure 20: View from Camp on 29 Sept 2015 - note asphalt surface



Figure 21: View from Camp on 10 June 2015



Figure 22 View from Camp on 5 May 2015 – Start of 2015 season – snow thawing out



Figure 23: View from Camp on 29 October 2014 – End of 2014 season, winter snowfall



Figure 24: View from Camp on 22 October 2014 (am) – after overnight snow



Figure 25: View from Camp on 21 October 2014 (pm) – site clear of snow



Figure 26: View from Camp on 27 May 2014 – Site clear of snow



Figure 27: View from Camp on 8 May 2014 – Start of season with snow on ground



Figure 28: Lorries queuing at Border Holding Area (12 May 2016)



Figure 29: Precast Concrete production, asphalt plant, crushing and grading areas



Figure 30: Muz Tor River Borrow Area – Note regrading on far bank, levelling forground



Figure 31: Truck refuelling at dedicated camp facility



Figure 32: Onsite refueling of plant by dedicated refueling truck



Figure 33: Dedicated On-site Medical Clinic at the Camp



Figure 34: Septic Tank installed behind Camp – Emptied to facility at Naryn



Figure 35: Overnight vehicle parking on rolled hardstanding



Figure 36: Waste bins in compound– Solid waste collected and disposed to At-Bashy



Figure 37: Oxygen equipment available at Camp medical centre



Figure 38: Camp accommodation. Note heat pumps and absence of litter

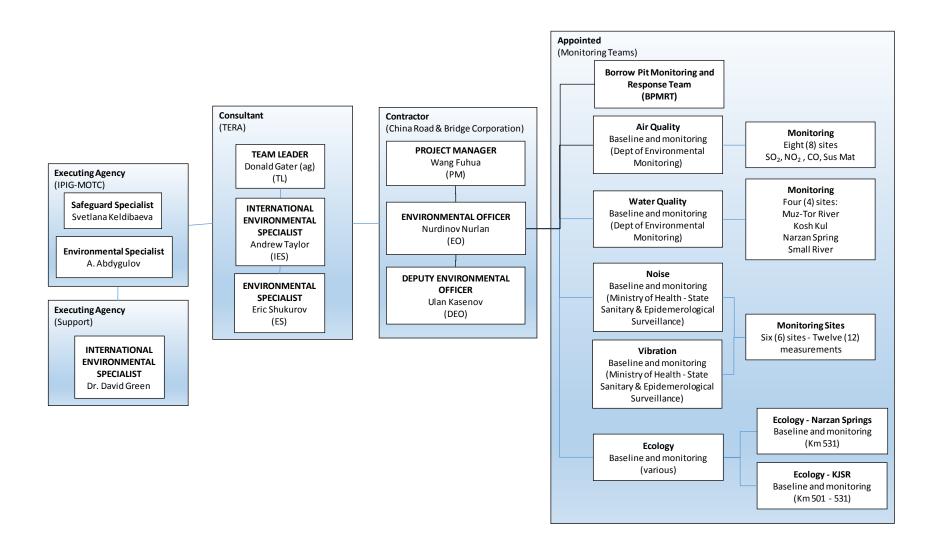
VII. ANNEX 3 – TRAINING AND EQUIPMENT PROCUREMENT FOR KJSNR AND RMU

Element	Attendees	Training module	Date	Delivery by	Procurement issues identified at meeting	Status at June 2016
Management of KJSNR	KJSNR management	Equipment procurement, including visit to proposed KJSNR laboratory	12 Nov 13	Dr Green (IPIG) assisted by A Taylor (TERA)	Water quality lab and field equipment to be specified, suppliers to be identified	Equipment identified and specified
Management of KJSNR (vehicle)	KJSNR management	How ecological elements are incorporated into the project and will be used to improve management of the KJSNR	7 May 14	Dr Green (IPIG) assisted by A Taylor (TERA)	4WD to allow access to site for monitoring purposes specification identified suppliers being identified Training at site by PIU IES and TERA NES	4WD specified and procured. Training programme initiated
Management of KJSNR	KJSNR management	On site visit to view progress and classroom session on the operation of borrow pits within KJSNR	8 Oct 2014	Dr Green (IPIG) assisted by A Taylor (TERA)	Nil	N/a
Management of KJSNR	KJSNR management	Management of the reserve: (i) existing management plan; (ii) Extent of monitoring under the project; and (iii) monitoring requirements beyond the project.	9 Oct 2014	Dr Green (IPIG) assisted by A Taylor (TERA)	4WD vehicle to access the reserve and water quality monitoring equipment. Both include training. Suppliers identified, procurement in progress.	4WD specified and procured. WQ Monitoring equipment specified RFQ issued
Management of KJSNR	KJSNR management	Management of the reserve- procurement of equipment, progress on ecological monitoring	21 May 15	Green MoTC ADB	4WD vehicle to access the reserve under procurement. Mobile accommodation trailer at reserve is being specified and water quality monitoring equipment suppliers being sought	4WD specified and procured. Mobile trailer and WQ equipment specified and suppliers identified, RFQ issued.
Management of KJSNR	KJSNR management	On site training in ornithological monitoring	16 Sept 15	Shukerov (Tera NES)	4WD vehicle to access the reserve – handed over 5 Oct 2015.	n/a

	Spill Response Spill Response	RMU Spill response team RMU Spill response team	Personal safety, contain, control and remove. An introduction to the practices of spill control Practical module building on classroom workshop in October (See Annex 6)	22 September 2015 24 May 2016	Dr Green (IPIG) assisted by A Taylor (TERA) Dr Green (IPIG) assisted by A Taylor (TERA)	Spill control equipment. Spill control equipment including PPE (personal protection equipment) handed over	Spill control equipment including PPE (personal protection equipment) specified and procured n/a
Procurement outstanding	Management of KJSNR	KJSNR management	Workshop for Planning Ecological Monitoring at Chatyr-Kul	25 May 2016	Dr Green (IPIG) assisted by A Taylor (TERA)	Water quality monitoring equipment procurement outstanding	Need for laboratory in Naryn and trained professional to operate
	Management of KJSNR	KJSNR management	Workshop on Survey Design for Ecological and Water Quality Monitoring at Chatyr-Kul and design and use of databases	26 May 2016	Dr Green (IPIG) assisted by A Taylor (TERA)	Water quality monitoring equipment procurement outstanding	and maintain equipment. SAEPF agreed to take on this issue.
	Management of KJSNR	KJSNR management	On site training in Ornithological monitoring – North side of Lake.	7 Jun 16	E Shukerov (Tera NES) assisted by A Taylor (TERA)	4WD being actively used by KJSNR	n/a
	Use of Boat	KJSNR	Two modules: (i) Basic boat safety; and (ii) Basics of outboard engine maintenance	Sept 2016	Supplier or Taylor (TERA) ⁵	Boat, support equipment and preferred supplier identified RFQ returned	Instruction to proceed awaited. Training to be scheduled.
	Water Quality	KJSNR	How to calibrate use and maintain equipment	Sept 2016	Supplier (tbc)	Equipment and preferred supplier identified. RFQ returned	Instruction to proceed awaited. SAEPF preparing lab and technician appointment
	On site training in the use of spill control equipment	RMU	Using spill control equipment in a site situation. Using constructed spill controls in KJSNR	September 2016	Dr Green (IPIG) assisted by A Taylor	Equipment procured. Spill controls under construction.	Training scheduled for September 2016

⁵ Mr Taylor has attended and passed the Royal Yachting Association (UK) Day Skipper course delivered at the Department of Navigation, Riversdale College of Technology, Liverpool (UK) and holds a Certificate of Competency for the Operation of Pleasure Vessels at Master Grade II [vessels upto 13.7m] and Engineer Grade 2 (Type 1 & 2 [inboard engines] & 3 [outboard engines upto 160hp]) issued by the Marine Department (HK) under the Shipping and Port Control Ordinance of Hong Kong.

VIII. ANNEX 4 - ORGANIZATION CHART FOR ENVIRONMENTAL MANAGEMENT (2016 SEASON)



IX. ANNEX 5 - STATUS OF BORROW PITS - JUNE 2016 AUDIT

| Checkpoint | Km 529 + 200| | From Road | Some Pit 12 | Km 528 + 200| | From Road | Some Pit 3 | Km 518 + 600 | Some Pit 3 | Km 528 + 200| | From Road | Some Pit 3 | Km 528 + 200| | Some Pit 3 | Some Pit 4 | Some Pit 4 | Some Pit 5 | Some

Figure 39: Location of Borrow Pits

CAREC Transport Corridor 1 (Bishkek - Torugart Road) Project 3 - BNT3 - Km 479 to 538

Borrow Pit Restoration Audit


Date of Audit: 2 Jun2 2016

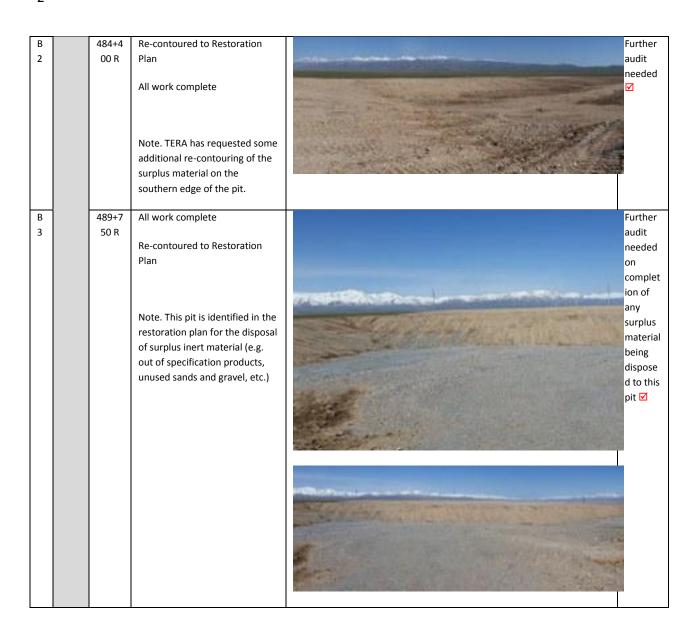
Time of Audit: 08:45


Weather at Audit: Sunny and bright

Present			
1 Nurdinov Nurlan Environmental Officer		Environmental Officer	China Road and Bridge Corporation (CRBC)
2	Andrew Taylor	International Environmental Specialist	TERA International Crown Inc. (TERA)
3	Eric Shukerov	National Environmental Specialist	TERA International Group Inc. (TERA)

Restoration followed the CRBC Borrow Areas Re-cultivation Project Under the CAREC Transport Corridor 1 (Bishkek Naryn Torugart road) Project 3 Km 479 to 538 (Village At Bashy 2015) approved by SAEPF 23 October 2015 (Ref No.023/302 signed Kalybek uulu Bolotbek, Chairman of the Naryn Regional Management, State Agency on Environmental Protection and Forestry).







В	495+5	Re-contoured to Restoration	A	Further
6	00 R	Plan		audit
		All work complete		needed
В	497+5	Not used		Not
7	00 R			used
	499+3	Re-contoured to Restoration		Further
	00 L	Plan		audit
		All work complete		needed ⊠
		Note. New pit added for the 2015 construction season		